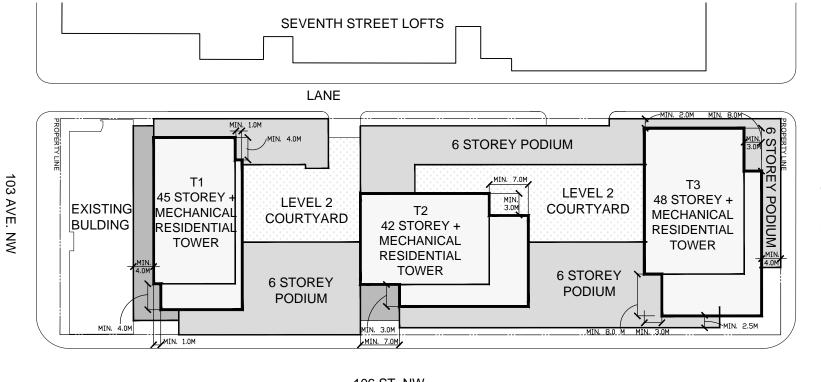


WZMH ARCHITECTS RISE MASSEY HARRIS DC1 SILE 1:800 SILE PLAN - APPENDIX 1

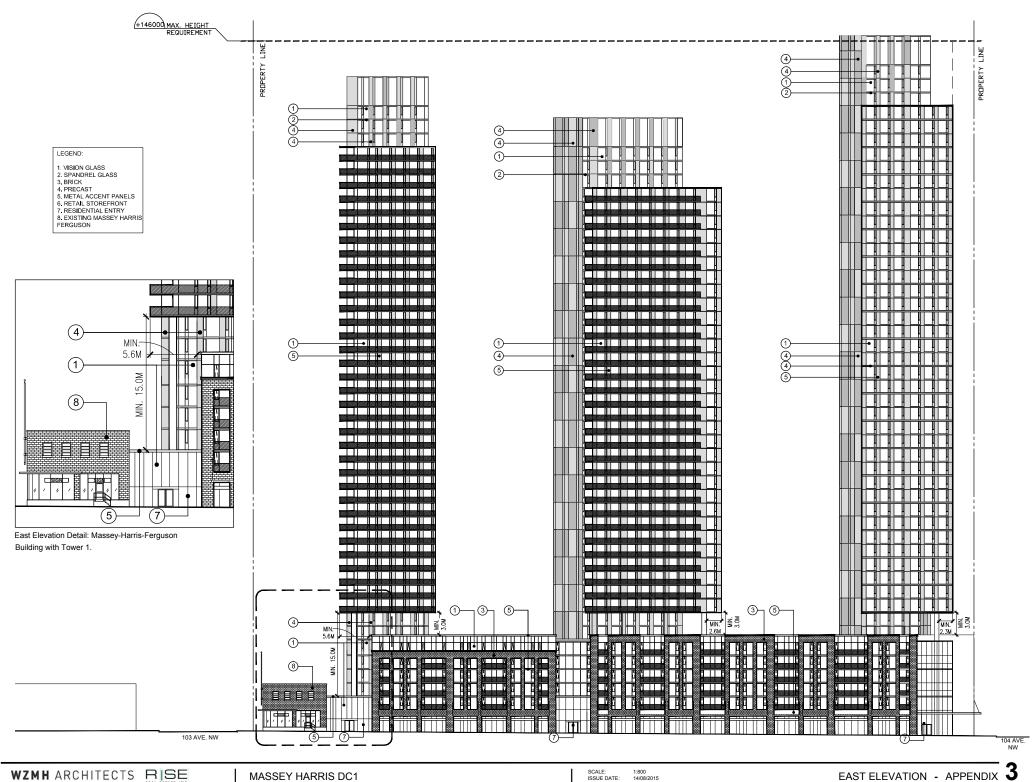


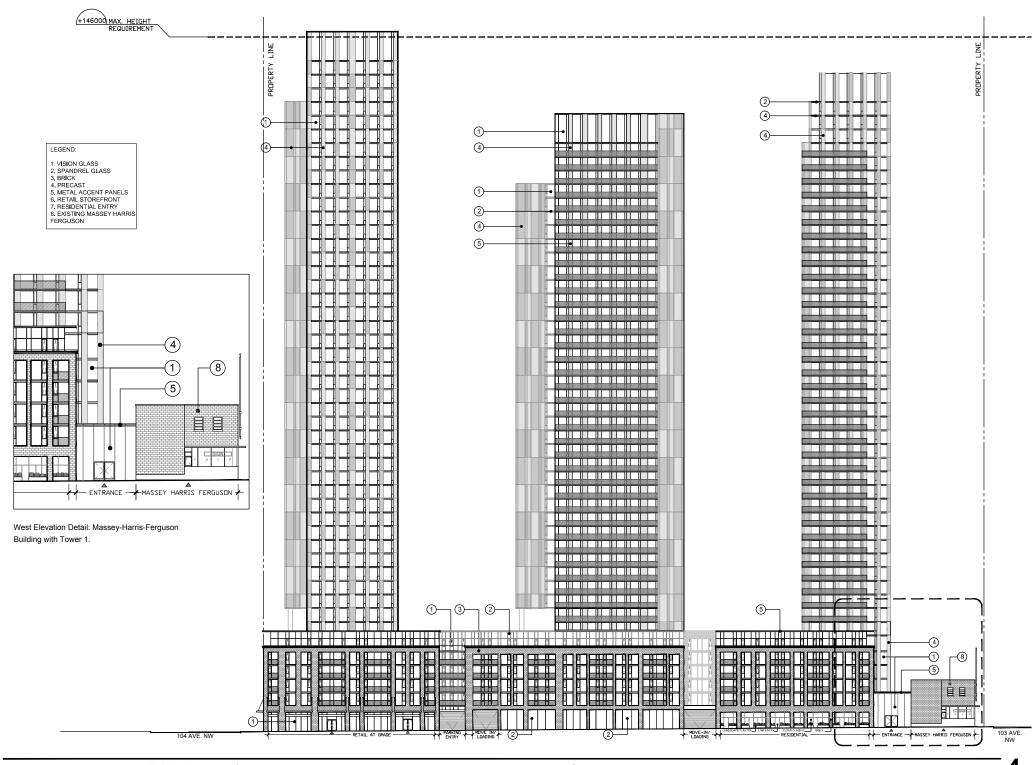


106 ST. NW

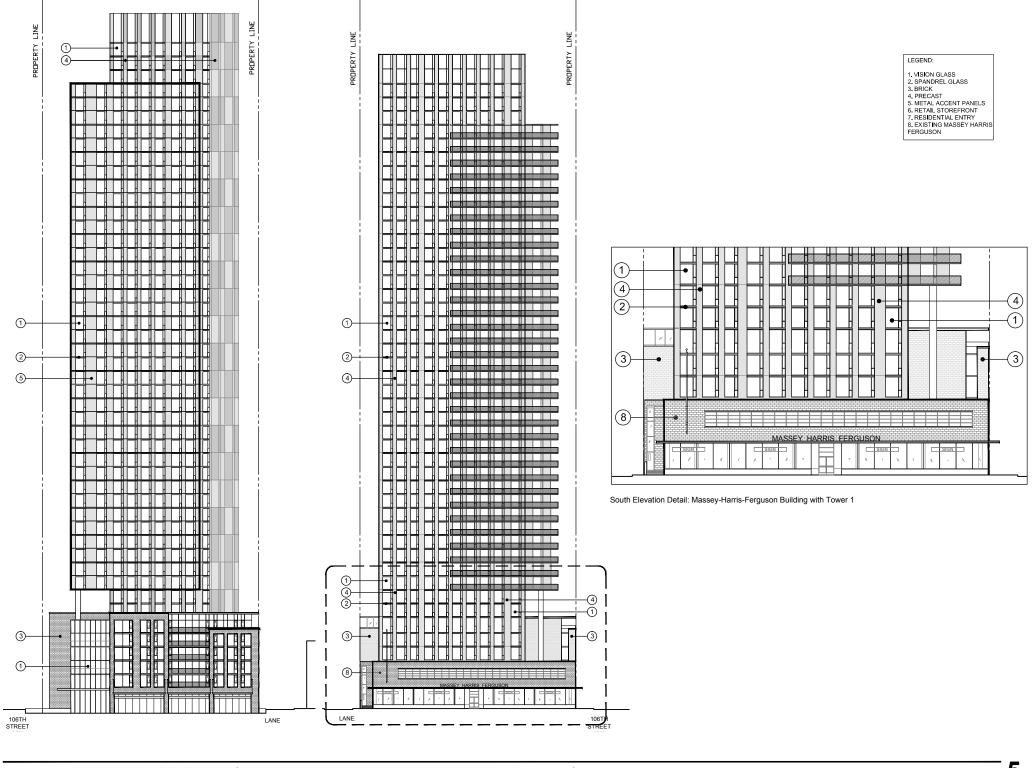
JEFFERSON LOFTS

TOWER SETBACKS - APPENDIX 2 SCALE: ISSUE DATE: \odot WZMH ARCHITECTS RISE MASSEY HARRIS DC1



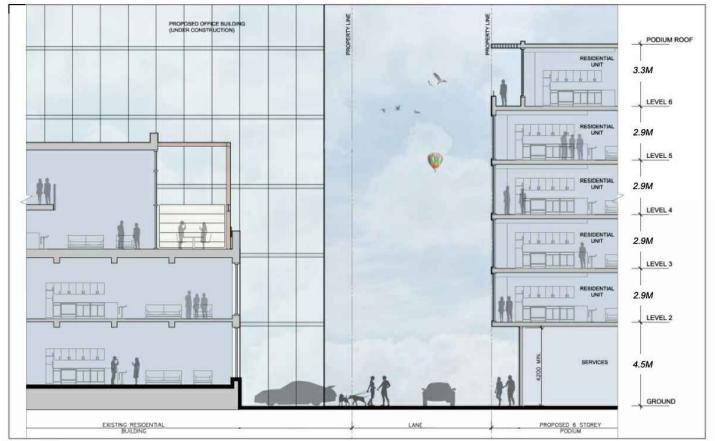


WZMH ARCHITECTS RISE | MASSEY HARRIS DC1 | SCALE: 1:800 | WEST ELEVATION - APPENDIX 4



WZMH ARCHITECTS RISE MASSEY HARRIS DC1 SCALE: 1:800 SOUTH / NORTH ELEVATIONS - APPENDIX





SECTION A



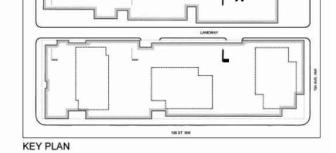


PHOTO OF LANE #1

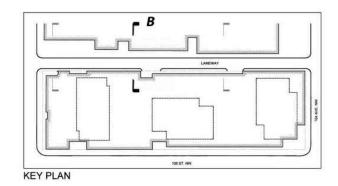
WZMH ARCHITECTS RISE | MASSEY HARRIS DC1 | SCALE: ISSUE DATE: 14/08/2015 | ALLEY CROSS SECTIONS - APPENDIX 7A




SECTION B



PHOTO OF LANE #2

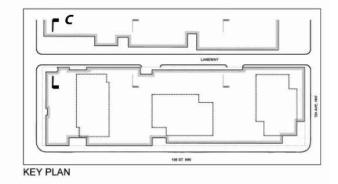


WZMH ARCHITECTS RISE | MASSEY HARRIS DC1 | SCALE: 14/08/2015 | ALLEY CROSS SECTIONS - APPENDIX 7B

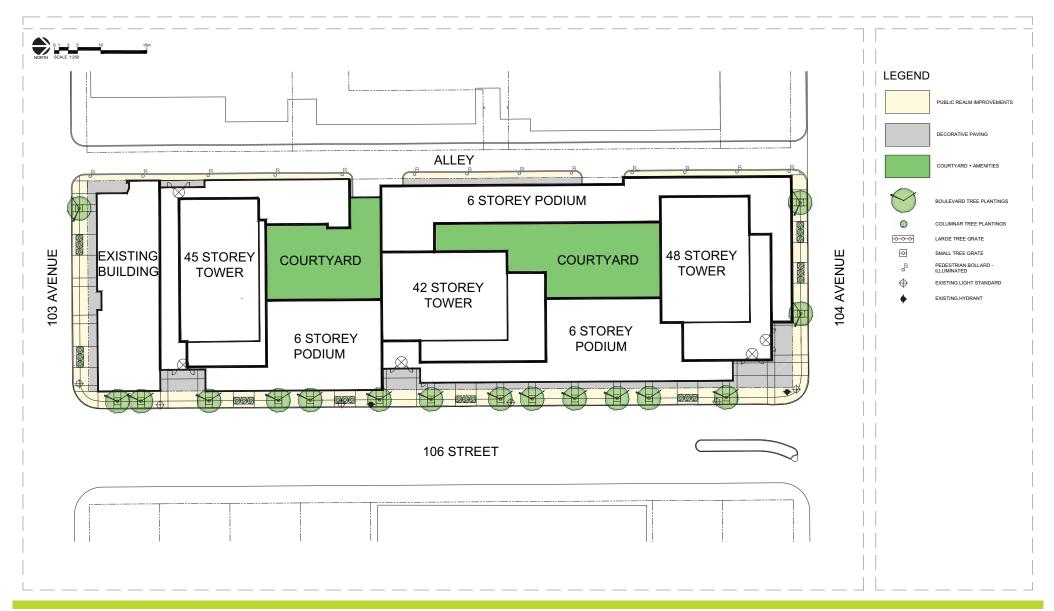


SECTION C





WZMH ARCHITECTS RISE | MASSEY HARRIS DC1 | SCALE: 14/08/2015 | ALLEY CROSS SECTIONS - APPENDIX 7C

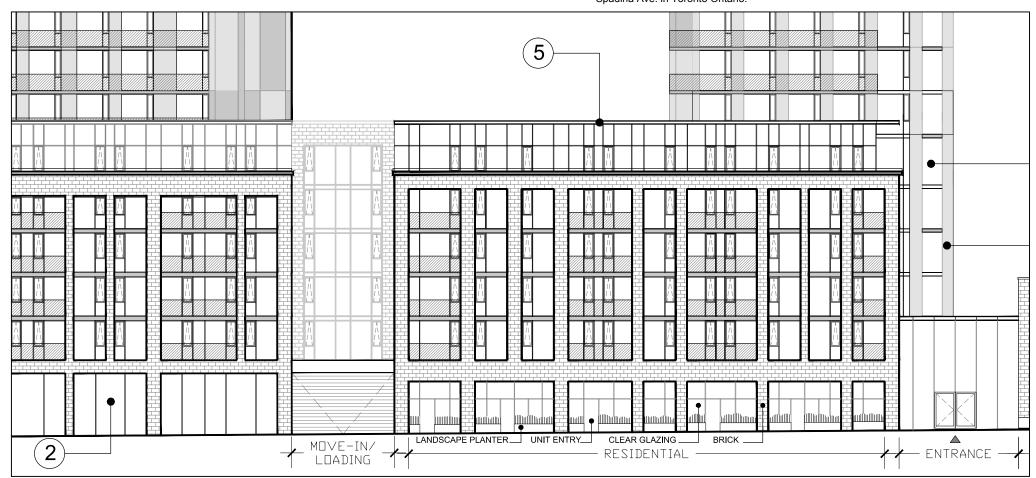


MASSEY HARRIS REDEVELOPMENT | APPENDIX 8 - LANDSCAPE PLAN DC1 SUBMISSION

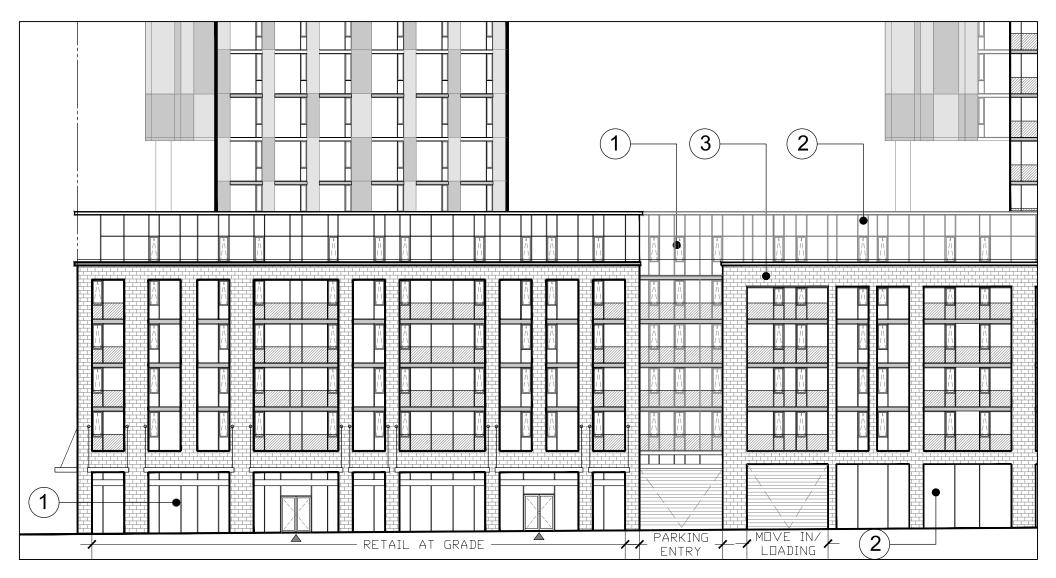




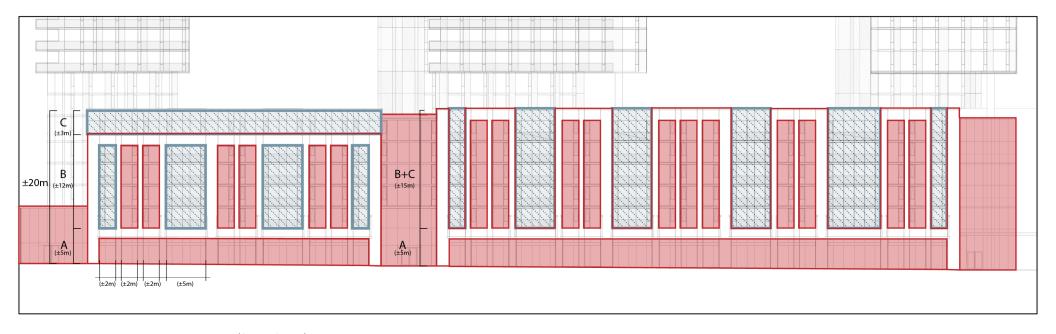
Example of lane facing residential units at 10 Capreal Ct. near Fort York Blvd and Spadina Ave. in Toronto Ontario.



LANE ELEVATION OF RESIDENTIAL T1 & T2



LANE ELEVATION OF RETAIL AT GRADE

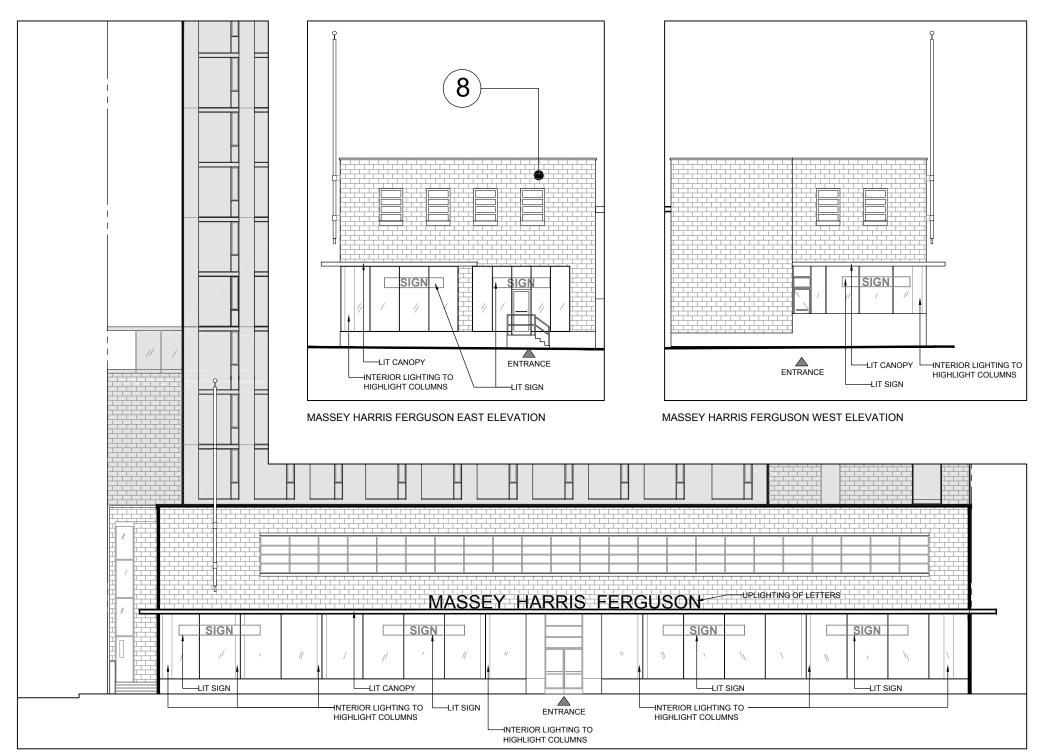


EAST ELEVATION PODIUM PROPORTIONS (Approximate)

WZMH ARCHITECTS RISE | MASSEY HARRIS DC1 | SCALE: 1:500 | 14/09/2016 | EAST ELEVATION PODIUM - APPENDIX 11



MASSEY HARRIS DC1



MASSEY HARRIS FERGUSON SOUTH ELEVATION